## Spatial Distribution of PM<sub>2.5</sub>-bound Polycyclic Aromatic Hydrocarbon (PAHs) over Xi'an nine communities of northwest China

H.M. Xu<sup>1,2,3</sup>, J.J. Cao<sup>3</sup>, M.L. Gao<sup>4</sup> and B. Guinot<sup>2</sup>

<sup>1</sup>Department of Environmental Science and Engineering, Xi'an Jiaotong University, Xi'an, China <sup>2</sup>Observatoire Midi-Pyrénées, Laboratoire d'Aerologie, CNRS/Université de Toulouse, France <sup>3</sup>Key Lab of Aerosol Chemistry & Physics, Institute of Earth Environment, CAS, Xi'an, China <sup>4</sup>University of California, Berkeley, USA Keywords: PAHs, spatial distribution, community, health risk. Presenting author email: xuhongmei@ieecas.cn

To investigate the spatial variability of PAHs associated with respirable particulate matter (PM), 16 PAHs were measured in 24-h integrated PM<sub>2.5</sub> samples collected simultaneously at 9 communities of Xi'an, China, from 15 to 21 June, 2013. The PAH concentrations ranged from 32.4 to 104.7 ng m<sup>-3</sup>, with an average value of  $57.1 \pm 23.0$  ng m<sup>-3</sup>. The PAH concentrations at suburban communities (average: 86.3 ng m<sup>-3</sup>) were much higher than those at urban communities (average: 48.8 ng m<sup>-3</sup>), due to the significant number of locally distributed sources and mixed land use at suburban area (Figure 1).

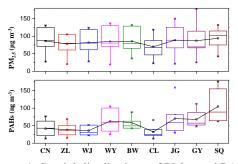


Figure 1. Spatial distributions of PM<sub>2.5</sub> and PAH concentrations at 9 Xi'an communities.

Elevated PAH levels were observed to occur downwind and industrialized area (west and northwest of Xi'an), suggesting the contribution of local sources. A suburban-urban decline trend of PAH concentrations in this study may be attributable to the disorganized management of motor vehicles and massive building constructions (Figure 2).

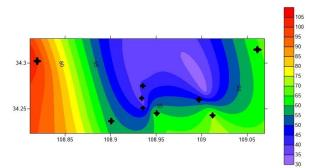


Figure 2. Kriging interpolation of PAH concentrations (units: ng m<sup>-3</sup>) in Xi'an.

## Figure 2. Percentages of PAH ring concentrations at 9 Xi'an communities.

The average benzo[a]pyrene-equivalent toxicity  $(\Sigma[BaP]_{eq})$  at 9 communities during the sampling period was 6.9±2.2 ng m<sup>-3</sup>, showing a generally similar spatial distribution to PAHs (Figure 3) (Bi et al., 2003; Wang et al., 2006). The excess inhalation cancer risk derived from  $\Sigma[BaP]_{eq}$  indicated that average 8 persons per million community residents in Xi'an would develop cancer due to PM<sub>2.5</sub>-bound PAHs.

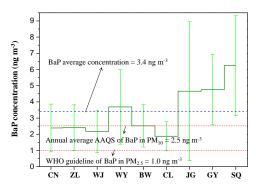


Figure 3. Spatial distributions of BaP concentrations at Xi'an 9 communities.

The much greater spatial variability of PAH relative to  $PM_{2.5}$  demonstrated variability in  $PM_{2.5}$  composition and confirmed the importance of the local scale for PAH exposure health risk assessment.

This study was supported by the Natural Science Foundation of China (NSFC) (Grant No. 41503096), the New Teachers' Scientific Research Support Plan of Xi'an Jiaotong University (Grant No. XJTU-HRT-002), and the Fundamental Research Funds for the Central Universities (Grant No. XJJ2015035).

- Bi, X.H., Sheng, G.Y., Peng, P.A., Chen, Y.J., Zhang, Z.Q. and Fu, J.M. (2003) Atmos. Environ. 37, 289-298.
- Wang, G.H., Kawamura, K., Lee, S.C., Ho, K.F. and Cao, J.J. (2006) *Environ. Sci. & Technol.* 40, 4619-4625.